












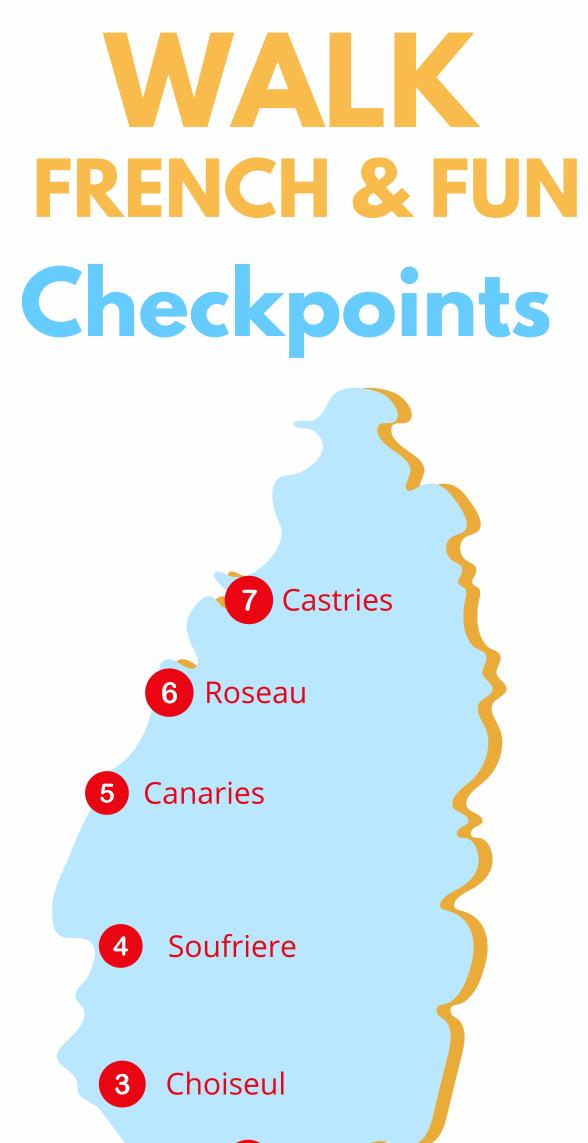
WALK FRENCH & FUN Main info

- Date: December 10 & 11, 2022 (overnight)
- **Road:** From Vieux Fort to Castries, West Coast
- **Distance:** 75.8 kilometers
- Meeting point: Philip Marcellin Grounds
- Meeting time: 3:00 PM, December 10
- Maximum arrival time: 12:00 PM, December 11
- Age requirement: 18+ or 8 to 17 if accompanied

Team registration: 5EC/Km



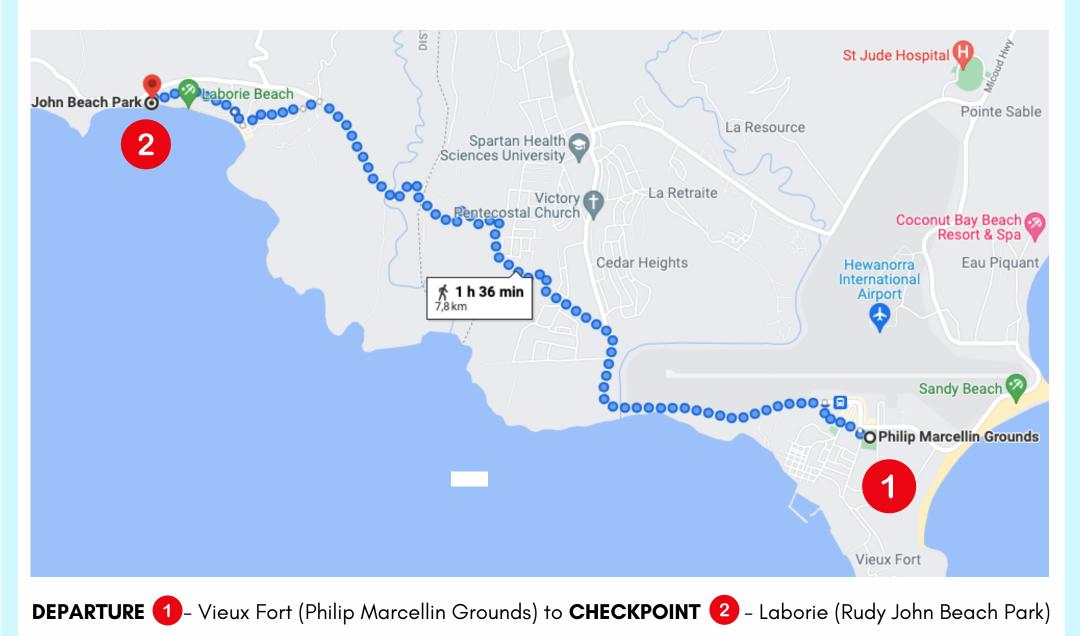






- DEPARTURE: **Vieux Fort,** Philip Marcellin Grounds
- CHECKPOINT 1: Laborie, Rudy John Beach park
- **Output** CHECKPOINT 2: **Choiseul**, La Fargue / Choiseul Secondary School
- CHECKPOINT 3: **Soufriere**, Soufriere Beach Park
- **•** CHECKPOINT 4: **Canaries**, Canaries Bridge
- CHECKPOINT 5: **Roseau,** Saint Lucia Distillers
- ARRIVAL: **Castries**, Pyramid of the Alliance Française

02



ELEVATION AT	SECTION	CUMULATIVE	LABORIE CHECKPOINT
VIEUX FORT	DISTANCE	DISTANCE	CLOSING TIME



The walk sets of from Philip Marcellin Grounds in Vieux-Fort. At this point, you must pay attention to the traffic. There is a small climb at the Laborie Service Station but this whole section is quite flat.





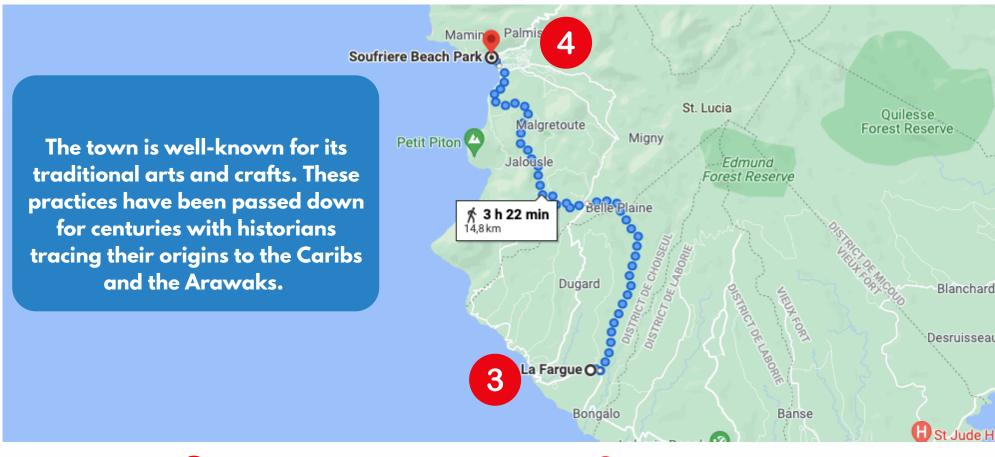
CHECKPOINT 2 - Laborie (Rudy John Beach Park) to CHECKPOINT 3 - Choiseul (La Fargue/ Secondary School)

ELEVATION AT LABORIE	SECTION DISTANCE	CUMULATIVE DISTANCE	CHOISEUL CHECKPOINT CLOSING TIME
🕇 161 m 🤳 76 m	8.1 km	16.1 km	8:15 PM



Things are getting serious now with a progressive climb before you reach La Fargue. You will need to switch one your head lamp as the sun sets.





CHECKPOINT 3 – Choiseul (La Fargue) to **CHECKPOINT 4** – Soufriere (Soufriere Beach Park)

ELEVATION AT CHOISEUL	SECTION DISTANCE	CUMULATIVE DISTANCE	SOUFRIERE CHECKPOINT CLOSING TIME
🕇 375 m 🔸 469 m	16 km	32.1 km	12:15 AM
DIFFICULTY RATING			

In this section, there is a progressive incline until Belle Plaine, and then a steady slope down. Make sure to follow the main road. Don't doubt yourself, we know you can do it !





CHECKPOINT - Soufriere (Soufriere Beach Park) to **CHECKPOINT** 5 - Canaries (Canaries Bridge)

ELEVATION AT SOUFRIERE	SECTION DISTANCE	CUMULATIVE DISTANCE	CANARIES CHECKPOINT CLOSING TIME
🕇 501 m 🤳 510 m	11 km	43.1 km	3:45 AM
DIFFICULTY _			



You will go from Soufriere Beach Park to Canaries Bridge through Morne Tabac Parrot Sanctuary. This section goes up, then it goes down. Ça va chauffer !





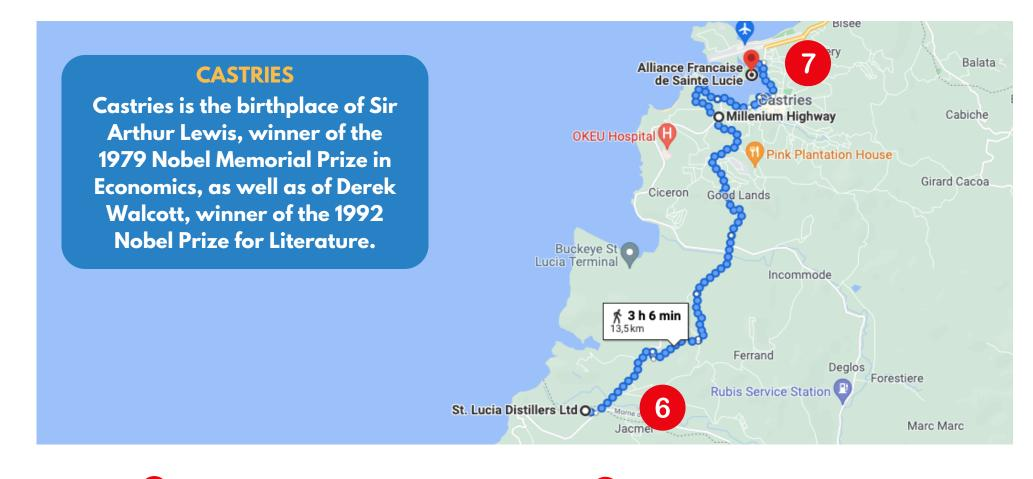
CHECKPOINT 6 - Canaries (Canaries Bridge) to **CHECKPOINT 6** - Roseau (Saint Lucian Distillers)

ELEVATION AT CANARIES	SECTION DISTANCE	CUMULATIVE DISTANCE	ROSEAU CHECKPOINT CLOSING TIME
↑ 492 m \downarrow 481 m	17 km	60.1 km	8:45 AM
DIFFICULTY			



A steep and undulating section: it is considered as the hardest one so expect it to be challenging. Many teams will walk this section early in the morning. Good luck !





CHECKPOINT 6 – Roseau (Saint Lucian Distillers) to ARRIVAL 7 – Castries (Pyramid of the Alliance Française)

ELEVATION AT ROSEAU	SECTION DISTANCE	CUMULATIVE DISTANCE	CHECKPOINT CLOSING TIME
🕇 364 m 🚽 370 m	15.7 km	75.8 km	ARRIVAL
DIFFICULTY			



Once in the Alliance Française garden, you will be able to relax, to meet the other walkers and to be proud of what you have achieved. Good luck for this final push !

YOU DID IT! +1 758720 3710 08 08 911






THE 758 ADVENTURERS



The 758 Adventurers is a Saint Lucian sport group that aims to explore the hidden gems of beautiful St Lucia while promoting a healthy lifestyle. They will make you discover some of the most fascinating treasures of nature on the island.





The Alliance Française de Sainte-Lucie is a non-profit organization that aims to promote the French language and the francophone cultures around the Caribbean. This organization colaborates and coordinates the network of the network of the Alliances Françaises of the Eastern Caribbean. It also works alongside with various local and international actors to remain the gold standard for French-language education and culture.



HAVE A NICE WALK AND ENJOY !